## **GETTING TO THE** NATIONAL MALL

The District is home to some of the best known attractions in the country and around the world. However, parking near our renowned museums, memorials and other sites is always in high demand. Why not take transit instead?

## **TRANSIT OPTIONS**



## Metrorail

Rides start at \$2 and require a SmarTrip<sup>®</sup> card. wmata.com/rail



## **DC** Circulator

Buses arrive every 10 minutes. Ride for just \$1. dccirculator.com

## **Capital Bikeshare**

Rates start at \$8 with unlimited trips under 30 minutes. Download the Capital Bikeshare App to locate bikes and stations. capitalbikeshare.com

## Metrobus

Buses run on a schedule and rides cost \$2 wmata.com/ bus

## LOCATION DETAILS



### AFRICAN AMERICAN HISTORY & CULTURE MUSEUM

#### Smithsonian • •

- 15th St. SW & Jefferson Dr. / 15th St. NW & Madison Dr.
- d.C Jefferson Dr. & 14th St. SW
- $\square$ 11Y, 13Y, 16X, 30N, 30S, 32, 33, 36, 52, 63, 64, D1, N3, S2, S4, X1, V1



### **AIR & SPACE MUSEUM**

- L'Enfant Plaza • • • •
- Jefferson Dr. SW & 7th St.
- at Marvland & Independence Ave. SW / 7th & C St. SW
- 52, 54, 74, 16X, V1, X1

## 

## **AMERICAN HISTORY MUSEUM**

- Federal Triangle • Smithsonian
- Madison Dr. NW & 12th St.
- àt Jefferson Dr. & 14th St. SW / Jefferson Dr. & 12th St. SW / 10th St. & Constitution Ave. NW
- 11Y, 13Y, 16X, 30N, 30S, 32, 33, 36, 52, 63, 64, D1, N3, S2, S4, X1, V1



#### AMERICAN INDIAN MUSEUM

- Federal Center SW • L'Enfant Plaza
- 3rd St. NW near Madison Dr. NW
- Maryland & Independence ato Ave. SW / Washington & Independence Ave. SW

30N, 30S, 32, 33, 36, P6, P17, P19, W13



### **ARLINGTON NATIONAL CEMETERY**

- **.** Arlington National Cemetery •
- đ. N. Meade & 14th St. N
- 4A. 4H. 13F. 13G



ato

ato

00

00

Q

d'o

LINCOLN MEMORIAL

S1, X1

MARTIN LUTHER

KING, JR. MEMORIAL

Smithsonian • • •

W. Basin Dr. SW near

Independence Ave.

7Y, H1, L1, N3, X1

Ohio Dr. & West Basin Dr. SW

**PRINTING & ENGRAVING** 

Smithsonian • •

15th St. SW near Maine Ave.

HOLOCAUST MEMORIAL MUSEUM

l'Enfant Plaza

(exit station at 12th St.

15th St. SW near Maine Ave.

JEFFERSON MEMORIAL

E. Basin Dr. SW at

Smithsonian

Jefferson Memorial

Jefferson Memorial /

11Y, 13Y, 16X, 52, V1

Foggy Bottom 🔵 🔵 🜑

Lincoln Memorial Circle SW

Lincoln Memorial / 21st St.

& Constitution Ave. NW

7Y, 31, 39, 80, H1, L1, N3,

Ohio Dr. & West Basin Dr. SW

and Independence Ave.)

Jefferson Dr. & 14th St. SW

11Y, 13Y, 16X, 52, N3, V1, X1

Smithsonian • • •

l'Enfant Plaza

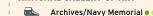
(exit station at 12th St.

and Independence Ave.)

Jefferson Dr. & 14th St. SW

11Y, 13Y, 16X, 52, N3, V1, X1

# NATIONAL GALLERY OF ART



- Madison Dr. NW & 4th St. / Madison Dr. NW & 7th St.
- d.O 10th St. & Constitution Ave. NW
- / 6th St. & Indiana Ave. NW X1, P6, 30N, 30S, 32, 34, 36, 39, 54, 70, 74, 79, A42,

A46, A48



### NATURAL HISTORY MUSEUM

- Smithsonian • •
- Madison Dr. NW & 7th St. / Madison Dr. NW & 12th St.
- d.C 10th St. & Constitution Ave. NW
- 11Y, 13Y, 16X, 30N, 30S, 32, 33, 36, 52, 63, 64, D1, N3, S2, S4, X1, V1



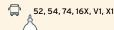
## ROOSEVELT MEMORIAL

- Smithsonian • • W. Basin Dr. SW near
  - Independence Ave. 00 Ohio Dr. & West Basin Dr. SW
- 7Y. H1. L1. N3. X1



## SMITHSONIAN VISITOR CENTER


- Federal Triangle • Smithsonian • • • L'Enfant Plaza Archives/Navy Memorial
- Jefferson Dr. SW & 12th St. / Jefferson Dr. SW & 7th St.
- ato 10th St. & Constitution Ave. / Jefferson Dr. & 12th St. SW / 7th St. & C St. SW / Independence Ave. & L'Enfant Plaza SW/DOE





## **U.S. CAPITOL**

Union Station • Capitol South • •



- at Marvland & Independence
- Ave, SW
  - 32, 34, 36, 39, 96, 97, X1, A11





godcgo.com

